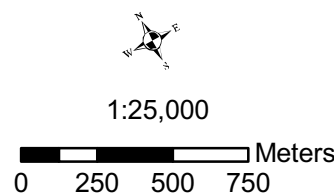
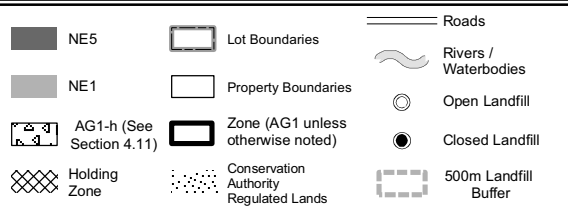
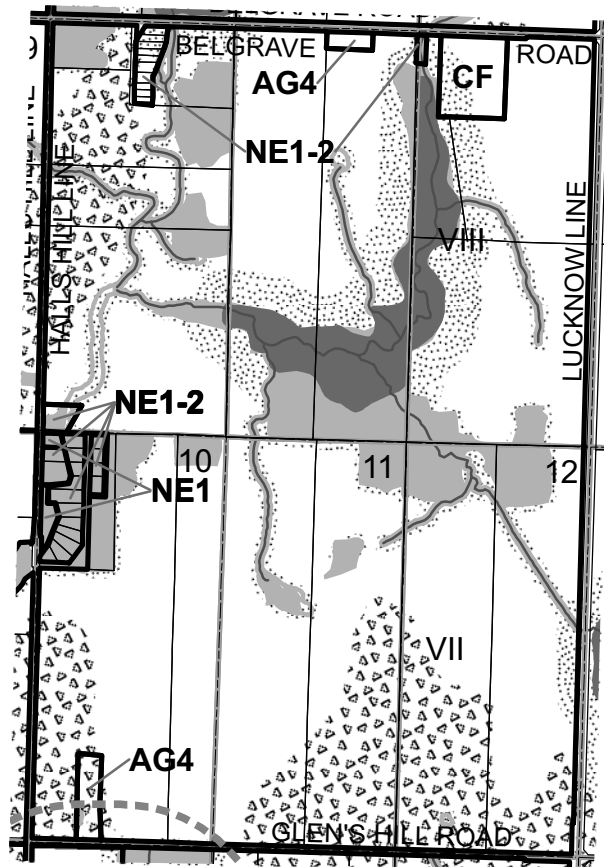


Amendments

Ashfield-Colborne-Wawanosh

Key Map 28  
Ashfield Ward

REVISION DATE February 1, 2008



**NOTE: Where zone label appears over NE1 or NE5 shading, zone label denotes applicable zone.**